



# 1. Hazard Assessment

# FLOODLABELGHANA

Flood Competence Center (HKC)

October 2023

### **CONTENT**






- FLOODLABEL Form
- Pluvial Flooding
- Fluvial Flooding
- Coastal Flooding











#### Some general information needs to be added:

FLOODLABEL Expert

#### **FLOODLABEL Form**


**FLOODLABEL Expert** 

Name and Date:





# **Assessment Categories**









#### Some general information needs to be added:

Address of the property

Address of the property		
Street, House number:		
City, District, Region:		
Postcode:		





# Hazard Assessment


Step 1: Pluvial Flooding

#### **FLOOD HAZARDS**

Pluvial Flooding











# Pluvial Flooding

Topographical conditions like depressions and slopes must be considered.

Is the building located in a depression?

#### If the answer is yes:

the building must be categorized as "high risk".

The risk is categorized as high because surface runoff follows the slope and thus accumulates in depressions.

If the answer is NO, slopes are investigated.

# In a depression?

pluvial flooding





### FLOOD LABEL GHANA



# Pluvial Flooding

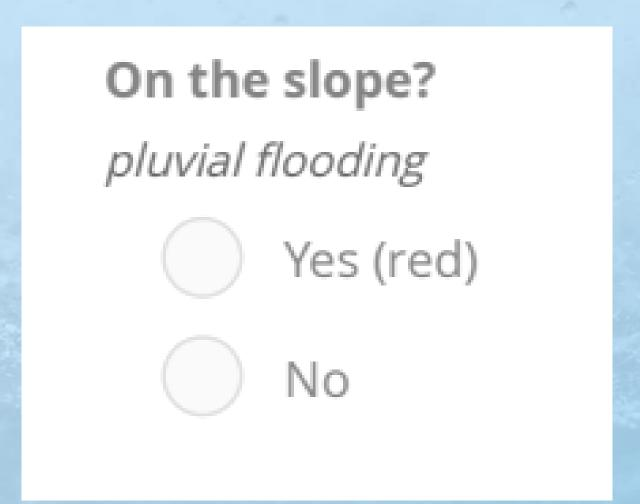
Is the building located on a slope?

#### If the answer is yes:

the building must be categorized as "high risk".

Surface runoff water flows downwards according to the slope.

#### If the answer is No:



# Pluvial Flooding





The course of the road is evaluated at the building.

If the street slopes towards the house, surface runoff is directed to the building....

#### Streets sloping towards property?

pluvial flooding



Yes (red)



No (yellow)

#### If the answer is yes:

the building must be categorized as "high risk".

#### If the answer is no:

the building must be categorized as "medium risk".

# Pluvial Flooding







# Pluvial Flooding





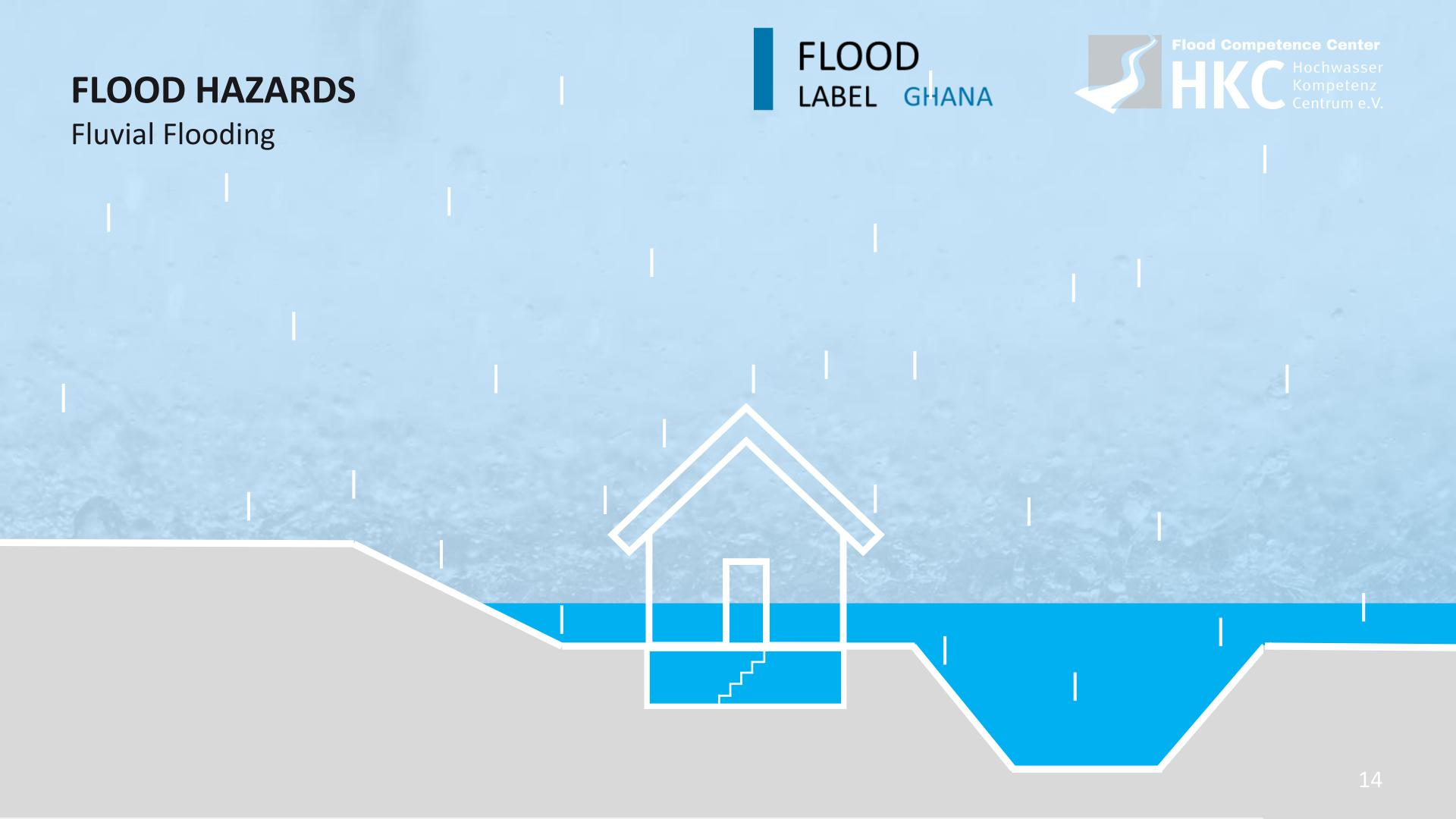






# Hazard Assessment

Step 2: Fluvial Flooding



### Fluvial Flooding





Look at the surroundings:

Is there a body of water nearby?

#### Location near waterbody?

fluvial flooding

( ) No (green)

( ) Yes

If the answer is no:



the building must be categorized as "no risk".

# Fluvial Flooding





If the answer is yes:

### How high is the building located?

fluvial flooding

- Under 2 metres (red)
- Over 2 metres (yellow)

# WATER LEVEL





#### Water level

Maximum water level?

- Ankle-high
- Knee-high
- Waist-high

#### Historical knowledge

(year of construction, previous damage ... )

e.g., from a flood mark







#### Some general information needs to be added:

Building information

#### **Basement?**

- Yes
- O No

#### **Building type?**

- Single storey mud building
- Single storey cement building
- Single storey walled cement building
- Multi storey building cement building
- Multi storey building cement building walled
- Compound house

# FLOODLABEL CERTIFICATE







FLOOD LABEL GHANA	Your Flood Risk	This FLOODLABEL shows the and flood risk for the buildi For further details on the r please refer to the Measu	ng by visual inspection. recommended measures	Developed by:  Flood Competence Center Hochwasser Kompetenz Centrum e.V.
ADDRESS	Hazard Type	no medium high	Flood Risk	no medium high
DIGITAL ADDRESS:  STREET:  HOUSE NR:  POST CODE:	Pluvial Flooding		Roof	
CITY: DISTRICT: REGION:	Fluvial Flooding		Foundation	
BUILDING INFORMATION BUILDING TYPE:	Coastal Flooding		Wall	
BASEMENT: No: Yes:			Sewer System	
GHANA GHANA	Final Score	Fixed Water Levels The house is protected to a water level of:  0,5 m 1 m		
Piloted with the University of Cape Coast	LL	DATE OF ISSUE	SIG	NATURE

# FLOODLABEL CERTIFICATE





FLOOD LABEL GHANA	Your Flood Risk	This FLOODLABEL shows the and flood risk for the buildir For further details on the r please refer to the Measur	ng by visual inspection. ecommended measures	Flood Competence Center
ADDRESS	Hazard Type		Flood Risk	
DIGITAL ADDRESS:  STREET:  HOUSE NR:  POST CODE:	Pluvial Flooding	no medium high	Roof	no medium high
CITY: DISTRICT: REGION:	Fluvial Flooding		Foundation	
BUILDING INFORMATION  BUILDING TYPE:	Coastal Flooding		Wall	
BASEMENT: No: Yes:			Sewer System	
GHANA GHANA	Final Score	Fixed Wate		0,5 m 1 m
Piloted with the University of Cape Coast	Til	DATE OF ISSUE	SIC	GNATURE

### **COASTAL FLOODING**





Protection of coastal buildings must be integrated into an overall strategy.

Within the FLOODLABEL concept:

Affected houses can be identified, but recommendations beyond behavioral precautions cannot be given here.

FLOOD LABEL GHANA	Your Flood Risk  This FLOODLABEL shows the current hazard situation and flood risk for the building by visual inspection. For further details on the recommended measures please refer to the Measure Booklet.		Developed by:  Flood Competence Center  HKC Hochwasser  Kompetenz  Centrum e.V.	
ADDRESS	Hazard Type	no medium high	Flood Risk	no medium high
DIGITAL ADDRESS:  STREET: HOUSE NR: POST CODE:	Pluvial Flooding		Roof	
CITY: DISTRICT: REGION:	Fluvial Flooding		Foundation	
BUILDING INFORMATION  BUILDING TYPE:	Coastal Flooding	×	Wall	
BASEMENT: No: Yes:			Sewer System	
GHANA GHANA	Final Score	Fixed Wate		0,5 m 1 m
Piloted with the University of Cape Coast	LL	DATE OF ISSUE	SIG	NATURE





#### **FLOODLABEL**

# **KNOW YOUR RISK** AND PROTECT YOUR PROPERTY

floodlabel.info

#### Contact us!

HochwasserKompetenzCentrum (HKC) e.V.

Ostmerheimerstr. 555

51109 Köln

Germany

E-Mail: floodlabel@hkc-online.de



















PARADeS Project in Ghana © 2023 by Prof. Dr. Mariele Evers, Dr. Sylvia Kruse, Ing. Georg Johann, Prof. Dr. Daniel Bachmann is licensed under CC BY-SA 4.0. To view a copy of this license, visit <a href="http://creativecommons.org/licenses/by-sa/4.0/">http://creativecommons.org/licenses/by-sa/4.0/</a>

Prepared by: Georg Johann, Helene Meyer Flood Competence Center (HKC) October 2023